D Street Traffic Calming & Active Transportation Quick-Build Project

COMMUNITY WORKSHOP OCTOBER 18, 2022



Meeting Overview

- Introductions
- Project Overview
- Speed Surveys, Collision
 History, & Feedback To Date
- Design Options
- Public Questions & Comments
- Next Steps



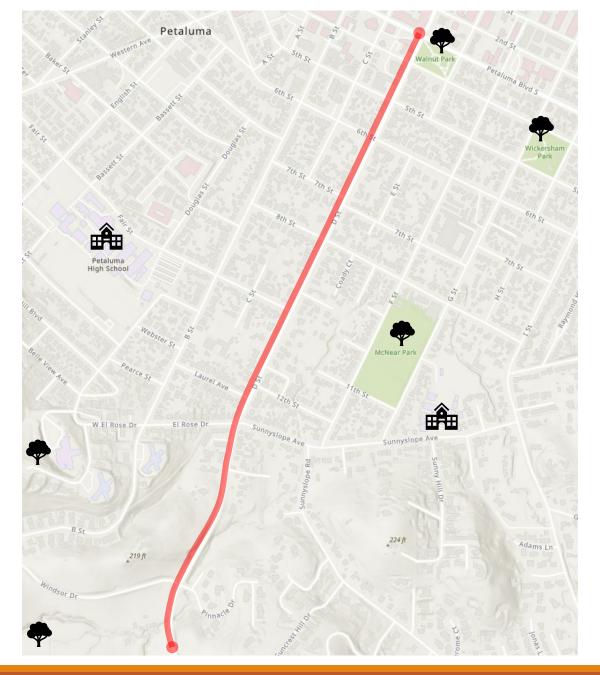
Project Overview

- Project Location
- Why D Street? Why Now? Why Quick-Build?
- Process / Timeline



PROJECT LOCATION

Petaluma Boulevard South to City Limits



Why D Street?



Deliver Immediate Safety Improvements

- Identified in Sonoma County Vision Zero Action Plan* as part of High-Injury Network**
- Four priority intersections identified in **Local Road Safety Plan**: Petaluma Blvd. S., 4th St., 5th St., & 6th St.^
- Lots of vehicle, pedestrian, and bicycle activity

^{*} The County's Vision Zero Action Plan (adopted by Petaluma) aims to eliminate all severe injuries and deaths from traffic collisions by 2030.

^{**} The High-Injury Network identifies roads where collisions occur more frequently and with greater injury severity relative to other Sonoma County roads.

[^] The City's Local Road Safety Plan is a comprehensive traffic safety plan that identifies priority locations that need safety improvements, along with potential countermeasures.

Why Now?



2025: D Street Road Reconstruction

- 2022-2023: Quick-Build Project (funded)
- 2024: Sewer & Water Main Replacement Projects (funded)
- 2025: Road Reconstruction Project (funding TBD)
- TBD: Windsor Dr. Roundabout by Scott Ranch Developer

Why Quick-Build?

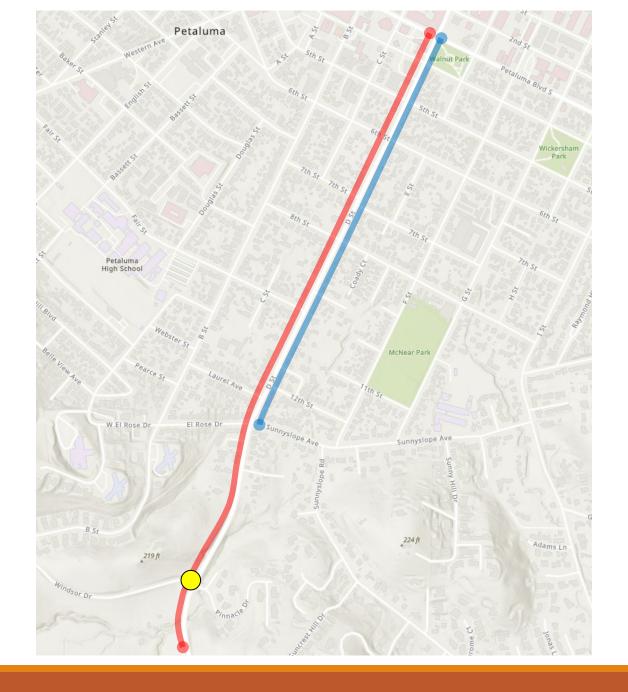


Install > Test > Evaluate > Adjust

- Quick, cost-effective, and easy to install, adjust, or remove
- Doesn't involve concrete or utility work
- Gives community an opportunity to experience proposed changes and provide feedback before they are made permanent through Road Reconstruction Project

PROJECT LOCATIONS

- Quick-Build Project (2023) & Road Reconstruction Project (2025)
- Sewer & Water Main Projects (2024)
- Roundabout (by Scott Ranch Developer; TBD)



Process / Timeline

- June 30: Project included in FY 22/23 Capital Improvement Program
- October 18: Community Workshop #1
- October 20 November 11: Online Survey
- November 2: Pedestrian & Bicycle Advisory Committee
- November/December: Community Workshop #2 –
 Share Proposed Design
- Winter 2022-23 (Dates TBD): Quick-Build Installation
- 2023-2024: Evaluate, Collect Feedback, & Adjust Quick-Build Elements



Poll Question:

What's your relationship with this stretch of D Street?

 What's your relationship with this stretch of D Street? (Single Choice) *

I live on D Street	(13/56) 23%
I live near D Street	(24/56) 43%
I don't live on or near D Street, but I use it regularly	(16/56) 29%
Other	(3/56) 5%

Poll Question:

How do you currently use this stretch of D Street?

How do you currently use this stretch of D Street? (Multiple Choice) *

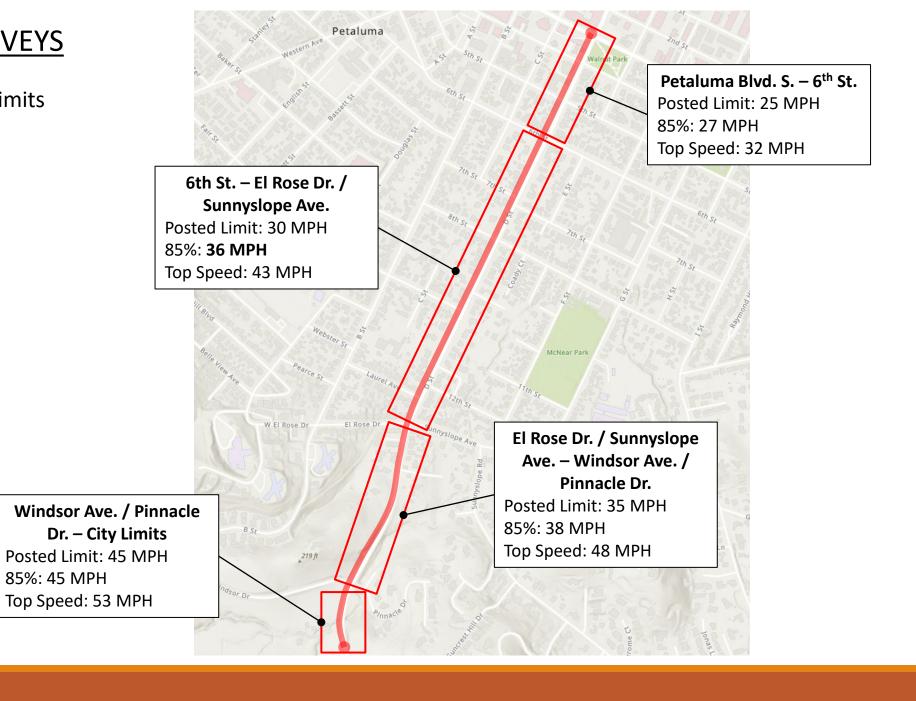
Walk, assistive mobility device, jog, etc.	(42/56) 75%
Bike, scoot, roll, etc.	(33/56) 59%
Drive	(47/56) 84%

Speed Surveys, Collision History, & Feedback To Date



SPEED SURVEYS

Project Limits



Collision History (2017-2021)

63 reported collisions (37 injuries; 2 severe injuries)*

VEHICLE vs VEHICLE: 49



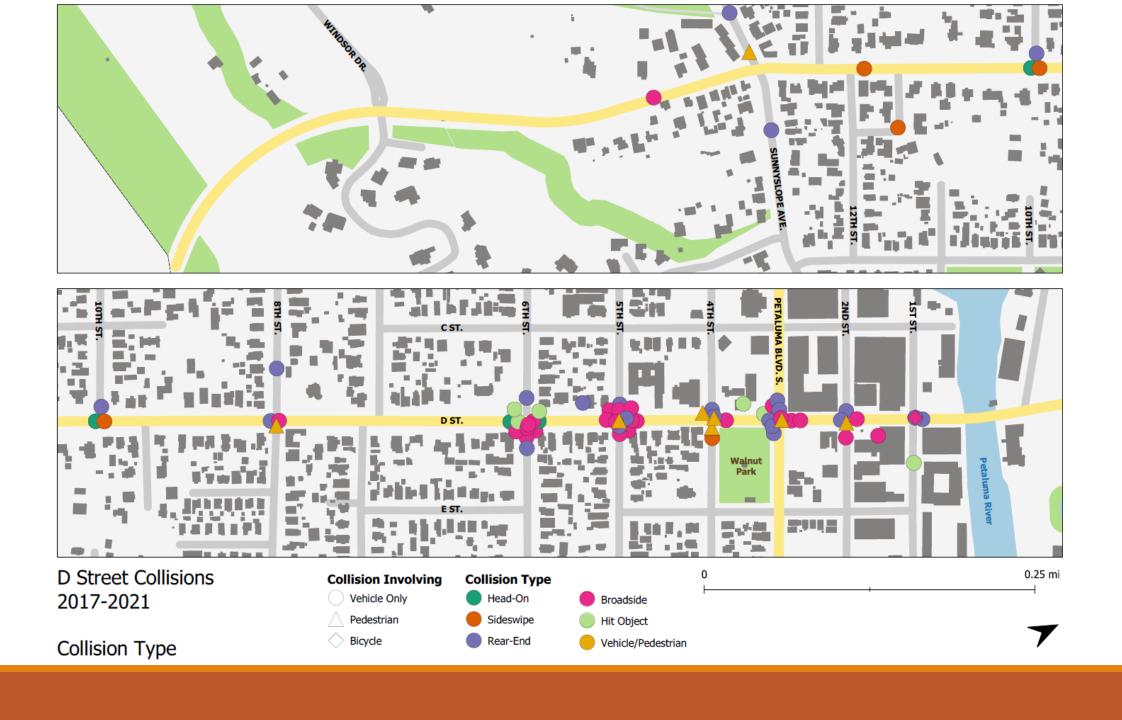
- 27 broadside
- 18 rear-end

VEHICLE vs PEDESTRIAN: 8



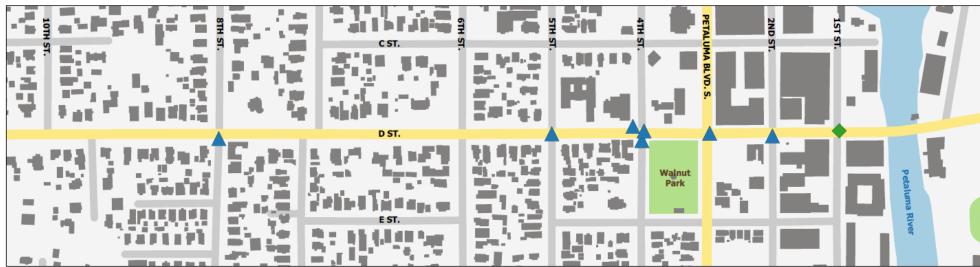
- 7 in crosswalk
- 1 outside crosswalk

*Does not include unreported collisions or near misses









D Street Collisions 2017-2021

Bicycle & Pedestrian Collisions

Bicycle & Pedestrian Collisions

A Pedestrian

Bicycle

City Limits

0 0.25 mi



Feedback Received to Date

D Street Coalition (Neighborhood Group)

- Refresh existing crosswalk and bike lane striping
- Install new crosswalks at Brown Ct., 10th St., 12th St., Michelle Ln., and Windsor Dr.
- Install speed feedback signs at Windsor Dr.
- Install traffic calming at Windsor Dr.

Project Webpage Comment Form

- Install crosswalks at 10th St. and 12th St.
- Improve bike lanes
- Slow traffic at Windsor Dr. intersection

- Traffic Calming
- Sight Distance
- Pedestrian Crossings
- Traffic Diverters
- Bike Lanes & Parking









- Traffic Calming
- Sight Distance
- Pedestrian Crossings
- Traffic Diverters
- Bike Lanes & Parking

Speed Feedback Signs



- **Purpose:** Bring drivers' attention to their current speed relative to the posted speed limit
- Proposed Locations:
 - **Inbound:** Windsor Dr., 12th St.
 - Outbound: 10th St.

- Traffic Calming
- Sight Distance
- Pedestrian Crossings
- Traffic Diverters
- Bike Lanes & Parking

Speed Reduction Lane Markings



- **Purpose:** Progressively reduced spacing gives drivers the impression that their speed is increasing.
- Proposed Locations:
 - Windsor Dr. (inbound)

- Traffic Calming
- Sight Distance
- Pedestrian Crossings
- Traffic Diverters
- Bike Lanes & Parking

Intersection Daylighting / Parking Prohibition



- Purpose: Prohibit parking near intersections to improve sight distance, especially for those waiting to cross D Street
- Proposed Locations:
 - Within 20-40' of two-way stop intersections and uncontrolled crosswalks: Laurel Ave., 12th St., Grossland Wy., 10th St., Brown Ct., 7th St., 5th St., 4th St.
 - Within 10-20' of all-way stop and signal-controlled intersections: Sunnyslope Ave., 8th St., 6th St.

- Traffic Calming
- Sight Distance
- Pedestrian Crossings
- Traffic Diverters
- Bike Lanes & Parking

Curb Extensions / Bulbouts



- Purpose: Improve pedestrian visibility, shorten crossing distance, and slow vehicle turning movements
- Proposed Locations:
 - All-way stop and signal-controlled intersections (where feasible): Sunnyslope Ave., 8th St., 6th St.
 - **Potential future crosswalk locations:** 12th St., 10th St.

- Traffic Calming
- Sight Distance
- Pedestrian Crossings
- Traffic Diverters
- Bike Lanes & Parking

Pedestrian Refuge Islands



- Purpose: Improve pedestrian visibility and shorten crossing distance
- Proposed Locations:
 - Uncontrolled crosswalks: 7th St., 5th St., 4th St.

- Traffic Calming
- Sight Distance
- Pedestrian Crossings
- Traffic Diverters
- Bike Lanes & Parking

Rectangular Rapid Flashing Beacons



- Purpose: Improve pedestrian visibility and the likelihood that drivers will yield to people waiting to cross
- Proposed Locations:
 - Uncontrolled crosswalks: 7th St., 5th St.

- Traffic Calming
- Sight Distance
- Pedestrian Crossings
- Traffic Diverters
- Bike Lanes & Parking

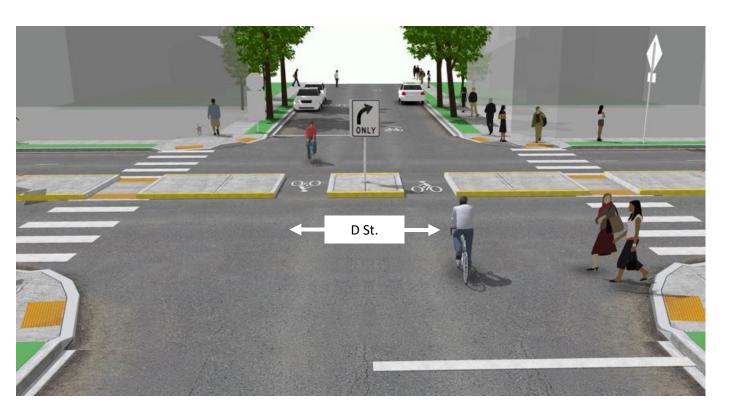
Traffic Diverters



- Purpose: Prohibit drivers from crossing D Street or making left turns onto or off D Street while also providing a refuge island for people crossing on foot or bike
- Proposed Locations:
 - 4th St. and/or 5th St.

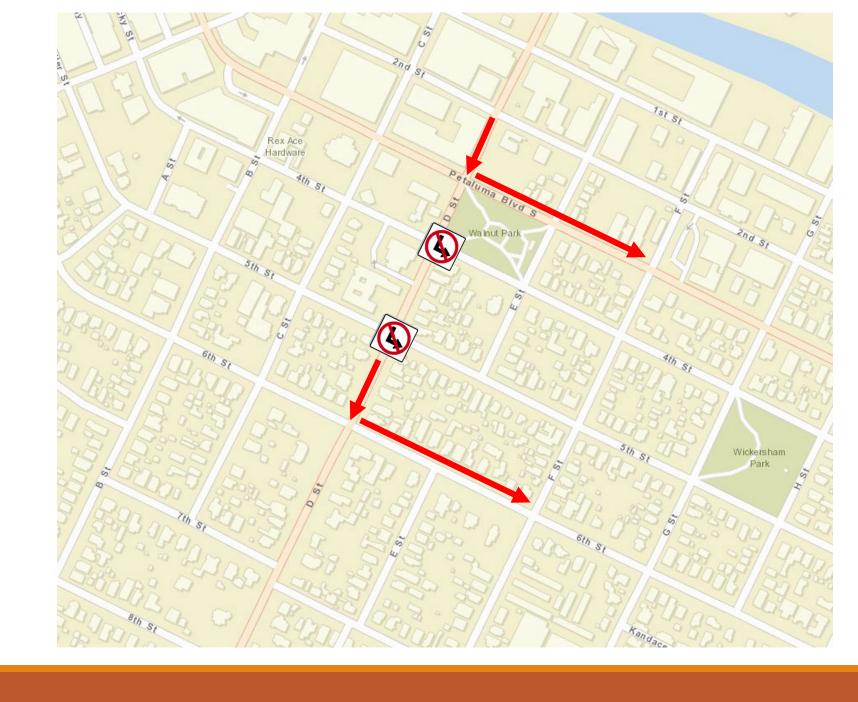
- Traffic Calming
- Sight Distance
- Pedestrian Crossings
- Traffic Diverters
- Bike Lanes & Parking

Traffic Diverters

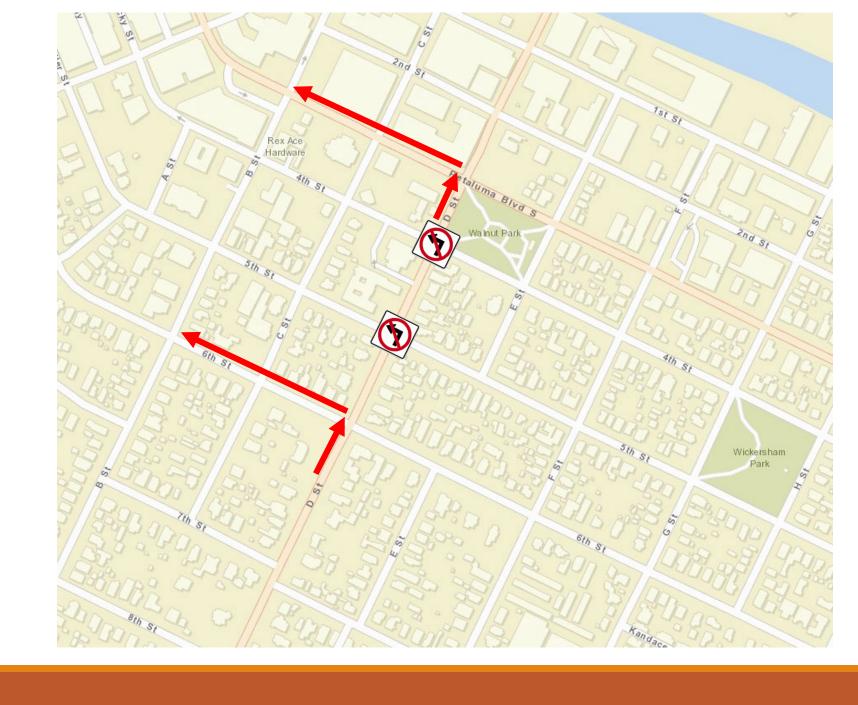


- **Purpose:** Prohibit drivers from crossing D Street or making left turns onto or off D Street while also providing a refuge island for people crossing on foot or bike
- Proposed Locations:
 - 4th St. and/or 5th St.

CIRCULATION IMPACTS: Southbound Left Turn



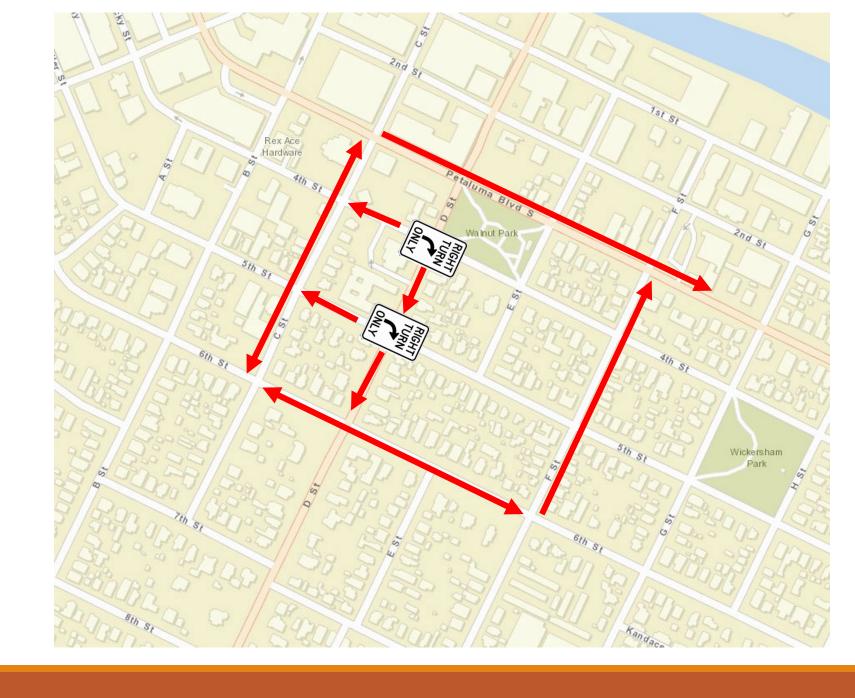
CIRCULATION IMPACTS: Northbound Left Turn



CIRCULATION IMPACTS: Westbound Thru/Left Turn



CIRCULATION IMPACTS: Westbound Thru/Left Turn

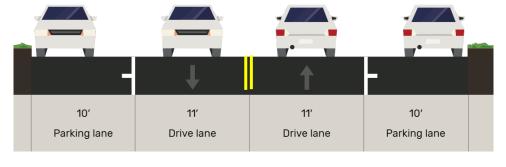


Poll Question: Are you in favor of testing traffic diverters?

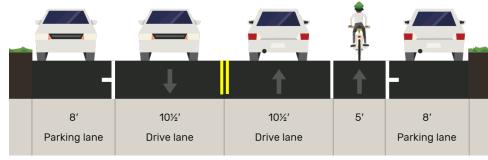
1. Are you in favor of testing traffic diverters? (Single Choice) *	
Yes, at both locations	(44/59) 75%
Yes, at 5th Street only	(2/59) 3%
Yes, at 4th Street only	(2/59) 3%
No	(6/59) 10%
Unsure	(5/59) 8%

- Traffic Calming
- Sight Distance
- Pedestrian Crossings
- Traffic Diverters
- Bike Lanes & Parking

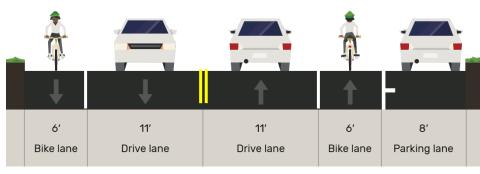
Bike Lane / Parking Options (Sunnyslope Ave. – Petaluma Blvd. S.)



- No bike lanes
- Wide parking lanes on both sides (similar to existing configuration)



- Bike lane in one direction
- Parking on both sides



- Bike lanes in both directions
- Parking on one side



- Buffered/protected bike lanes in both directions
 - No parking

Poll Question: Which bike lane option do you prefer?

 Which bike lane option do you prefer? (Single Choice) * 	
Existing configuration (wide parking lanes)	(9/63) 14%
Bike lane in one direction; parking on both sides	(12/63) 19%
Bike lanes in both directions; parking on one side	(18/63) 29%
Buffered bike lanes in both directions; no parking	(23/63) 37%
Unsure	(1/63) 2%

Next Steps



- October 18: Community Workshop #1
- October 20 November 11: Online Survey
- **November 2:** Pedestrian & Bicycle Advisory Committee
- November/December: Community Workshop #2 –
 Share Proposed Design
- Winter 2022-23 (Dates TBD): Quick-Build Installation
- 2023-2024: Evaluate, Collect Feedback, & Adjust Quick-Build Elements

Questions & Comments

Thank you for attending our Community Workshop. We welcome your comments and questions.

If you'd like to make a comment, please do the following:

- First, raise your virtual hand or press *9 if participating by phone.
- Next, the moderator will call on participants to unmute themselves and begin speaking.
- Speakers are encouraged to be respectful. Threats of violence or obscenity are grounds for removal from this meeting.

You may also share feedback and sign up for project updates at cityofpetaluma.org/DStreetTrafficCalming

Thank You!

